


Orienteering Event Safety Plan Fort Valley Flagstaff, Arizona




Event Director	Cell:		
Cell Reception	Coverage maps indicate cell phone reception is good depending of carrier (2-3 bars). Call 911		
Emergency Medical Service	Ambulance Police Fire Search	911 (reception is generally good and reliable)	
For Responders	Event Location - Registration Table		
	Fort Valley Trailhead north of Summit Fire District Station 37 Look for the orange and white orienteering signs.		
Event Location (UTM)	437495, 3900953		
Location (Lat/Long)	35.2497222, -111.6870556 35°14'59.0"N 111°41'13.4"W		
Event Location (Directions)	 Follow US 180 north to milepost 220. After milepost 220, turn right (east) on the second road on right. This is the paved Fort Valley Road. (The first right is the entrance to the Summit Fire District Station 37.) Continue on the paved Fort Valley Road approximately 0.1 miles to the first gravel road on the right. This is Forest Road 164B. Turn right onto the gravel 164B, then immediately right again to the Fort Valley trailhead. 		
Contacts			
Local Emergency Room Hospital	Flagstaff Medical Center Emergency Department (928) 773-2113 1200 N Beaver St, Flagstaff, AZ 86001	Approximately 4.5 miles Directions: see Attachment 1	
Park Ranger	Flagstaff Ranger Station +19285260866 - non emergency 5075 US-89, Flagstaff, AZ 86004		
Sheriff Department	Coconino County Sheriff (928) 643 7109 – non emergency 211 N Agassiz St, Flagstaff, AZ 86001		
Fire Department	Summit Fire District Station 37 (928) 213 5299 5500 N Fort Valley Rd, Flagstaff, AZ 86001		



Orienteering Event Safety Plan

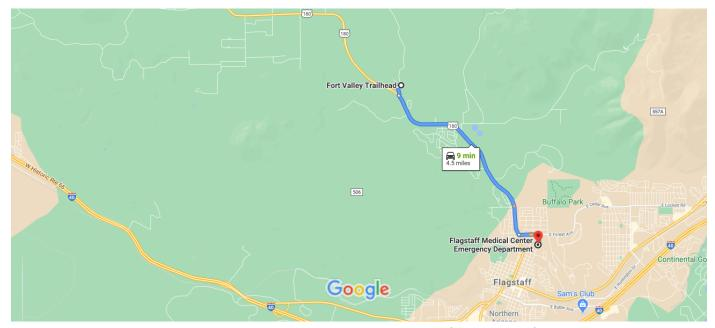
Safety Plan
Fort Valley
Flagstaff, Arizona



Attachment 1 Map to Local Emergency Hospital

Google Maps

Fort Valley Trailhead, Flagstaff, AZ to Flagstaff Medical Center Emergency Department Drive 4.5 miles, 9 min



Map data ©2020 Google 1 mi _____

Fort Valley Trailhead

Flagstaff, AZ 86001

†	1.	Head west	267 ft
4	2.	Turn left	— 367 ft
4	3.	Turn left onto US-180 E/N Fort Valley Rd	- 0.2 mi
4	4.	Turn left onto W Forest Ave	- 3.7 mi
L	5.	Turn right onto N San Francisco St	- 0.4 mi
Ļ	_	Turn right Destination will be on the right	— 0.2 mi
			85 ft

Flagstaff Medical Center Emergency Department

1200 N Beaver St, Flagstaff, AZ 86001

1 of 2 9/11/20, 3:36 PM